







ROUTE 7 CORRIDOR IMPROVEMENTS PROJECT

RESTON AVENUE TO JARRETT VALLEY DRIVE

Public Information Meeting

Route 7 Project Team (VDOT/Shirley/Dewberry)





Agenda



- Introductions
- Project Overview
- What's the Same? What's New?
- Design/Build Schedule
- Question & Answer Session



Introductions















ROUTE 7 CORRIDOR IMPROVEMENTS PROJECT WORKING GROUP



Project Management Team



Virginia Department of Transportation

- Arif Rahman, P.E., PMP Project Manager
- Michael Pruitt, CCM Construction Manager
- Christiana Briganti-Dunn, P.E., CCM Program Manager
- Bill Cuttler, P.E. Senior District Representative

Shirley Contracting Company, LLC

- Jeff Austin, P.E, DBIA Design-Build Project Manager
- Jennifer Thomas Alcott Public Relations Specialist

Dewberry Engineers Inc.

Steve Kuntz, P.E., DBIA – Design Manager



Stations Around the Room



- Roadway Design
- Right of Way
- Environmental/Noise Walls
- Traffic Engineering/Towlston Road Simulation
- Interactive Map
- Court Reporter
- Washington Gas Project

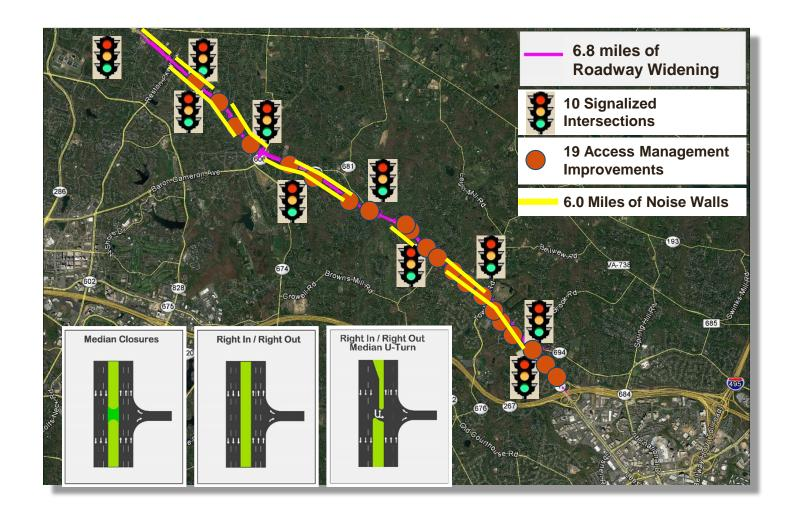




- Commonwealth Transportation Board awarded design-build contract to Shirley-Dewberry team on July 18, 2018.
- Contract amount: \$253M
- Total project budget: \$314M
- Project duration:
 - Overall: Approximately six years
 - Construction: Approximately five years



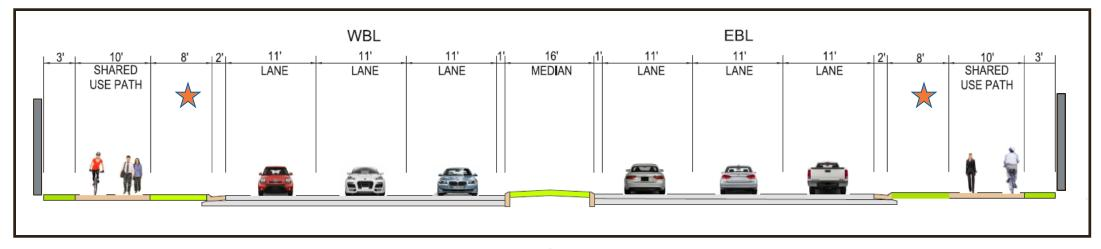








- Six (6) through lanes
- Shared use path on both sides of Route 7
- Potential noise walls outside of shared use path



Typical Section

★ Buffer strip may vary from 5 to 8 feet along the corridor, and the shared use path may be reduced to 8 feet in limited areas





Existing Route 7



- No shared use paths
- Two lanes in each direction
- Average Daily Traffic 52,140 vpd (2018)

Proposed Improvements



- Shared use paths (8 to 10 feet wide)
- Three lanes in each direction
- Average Daily Traffic 86,000 vpd (2040)



Lewinsville Road





Interim Milestone:

Open Lewinsville Road intersection and displaced left to traffic by Fall 2022



Route 7 Project Overview Difficult Run Crossing









- Baron Cameron Avenue at-grade intersection
- Early improvements
 - Triple left turn lanes from westbound Route 7 to Baron Cameron Avenue open to traffic late August 2019
 - Temporary Towlston Road widening Summer 2020
- Fewer stormwater management ponds
- Architectural treatment on and potentially fewer noise walls



Route 7 & Baron Cameron Avenue Intersection





^{*}Partial interchange is deferred to the future.

Existing Intersection:

- Two left-turn lanes from WB Route 7 to Baron Cameron Ave.
- Free flow right-turn from EB Route 7 to southbound Baron Cameron Ave.

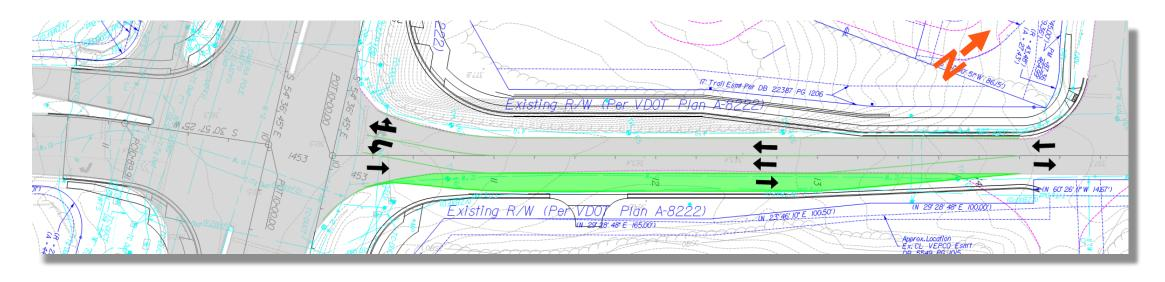
Proposed Intersection:

- Adds free flow right from NB Baron Cameron Ave. to eastbound Route 7 with auxiliary lane to Delta Glen Ct.
- Removes free flow right EB Route 7 to southbound Baron Cameron Ave.
- Third left-turn lane from WB Route 7 to Baron Cameron Avenue open by late August 2019.



Towlston Road – Early Improvements





Proposed Intersection:

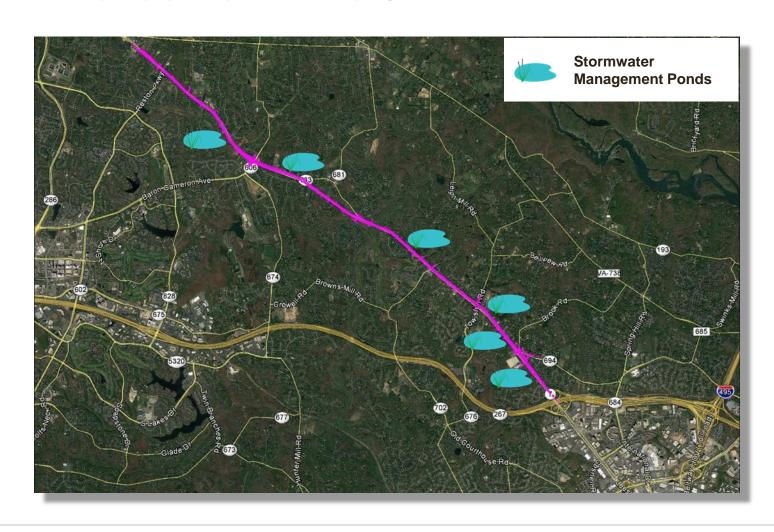
- Temporarily widen Towlston Road to the east (green)
- Provide 250 feet of left-turn stacking
- Implement early in the project phasing target Summer 2020



What's New? - Ponds

Reduce SWM Ponds from 11 to 6



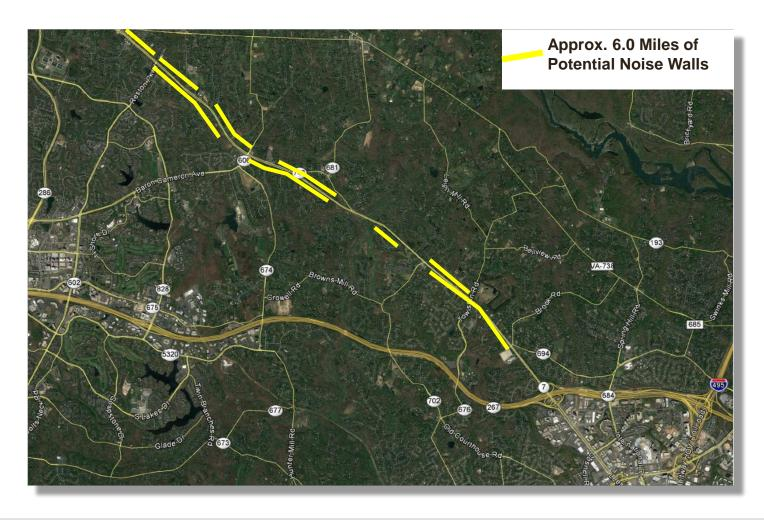




What's New? - Noise Walls

Potentially Fewer Noise Walls







ROUTE 7 CORRIDOR IMPROVEMENTS VDDT

Architectural Treatment on Noisewalls



Roadway Side

Residential Side


Images and finishes are representative renderings.



Route 7 Construction Schedule

ROUTE 7 CORRIDOR IMPROVEMENTS VOOT

Spring 2019 to July 2024



Early Construction Milestones:

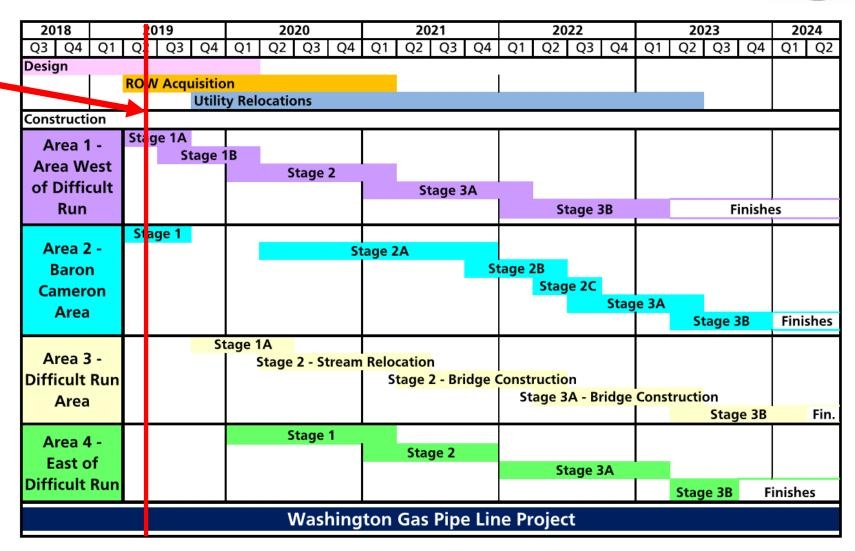
- Open third WB left-turn lane to Baron Cameron Avenue August 2019
- Open Lewinsville Road intersection and displaced left to traffic Fall 2022
- Open third lane from Riva Ridge Road to west end of project Fall 2022



Route 7 Design/Build Schedule



We are here:
May 2019





Temporary Lane Closure Hours



Spring/Summer/Fall 2019

Weekday lane closure hours

9:30 a.m. – 3 p.m. (2 p.m. on Fridays)

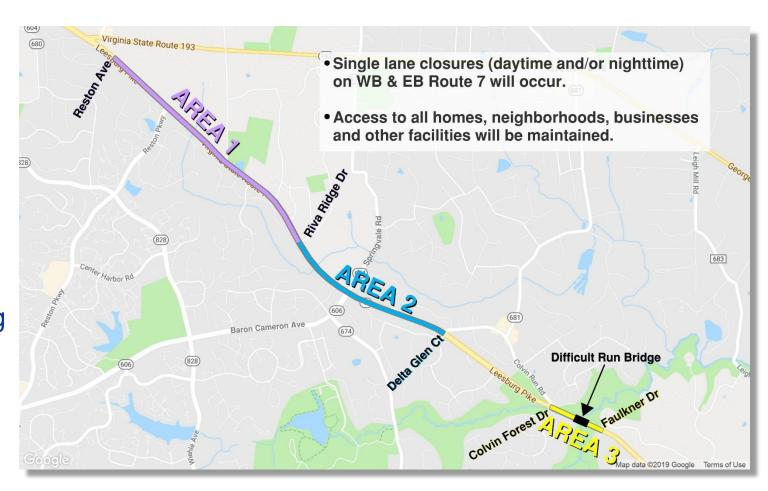
Nighttime lane closure hours

10 p.m. – 5 a.m. Sun. – Thurs. nights

10 p.m. – 9 a.m. Fri. night/Sat. morning

10 p.m. – 8 a.m. Sat. night/Sun. morning

Project will implement speed reduction to 45 MPH in active work zones.



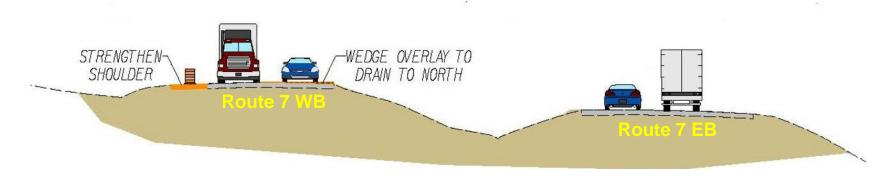


Area 1 - West of Difficult Run

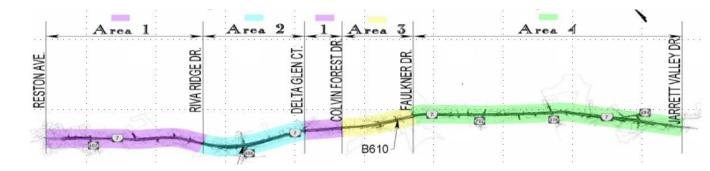
(Excluding Baron Cameron)



STAGE 1A: Strengthen WB Outside Shoulder and Wedge Overlay



Spring to Summer 2019



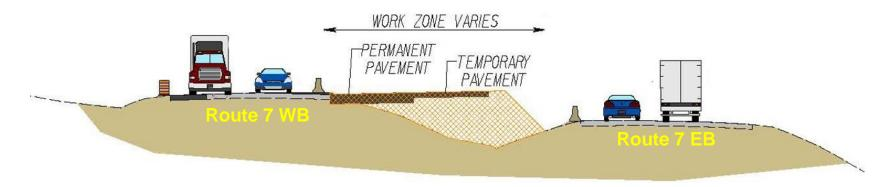


Area 1 – West of Difficult Run

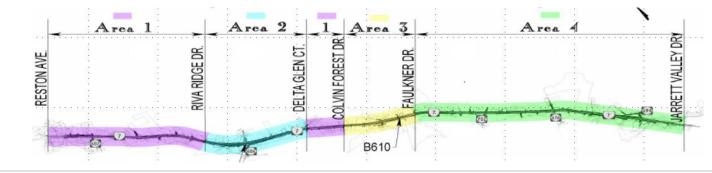
(Excluding Baron Cameron)



STAGE 1B: Construct Median Pavement



Summer 2019 to Spring 2020

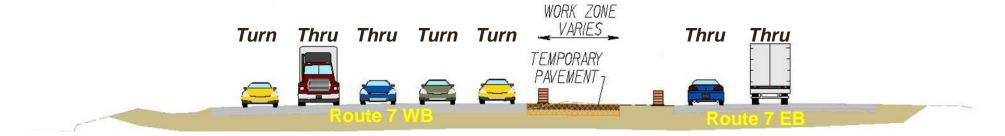




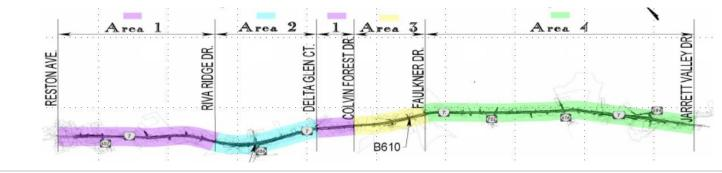
Area 2 - Baron Cameron Area



STAGE 1: Construct Temporary Pavement



Summer 2019





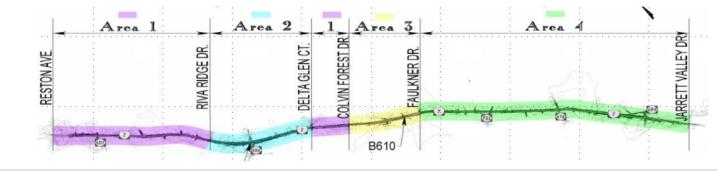
Area 2 - Baron Cameron Area



STAGE 2A: Construct North Portion of Permanent WB Lane & Temporary Pavement



By late August, 2019

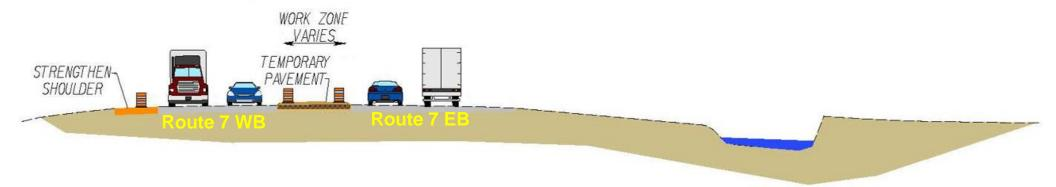




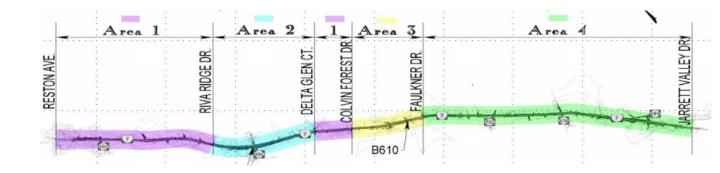
Area 3 - Difficult Run Area



STAGE 1A: Strengthen WB Outside Shoulder & Construct Temporary Pavement



Fall 2019 to Summer 2020





Project Outreach



Project website:

- Online interactive GIS map
- Lane closure information
- Traffic Alerts on 511virginia.org
- Updates & project-related documents

By E-Mail:

E-newsletters

Other:

- Site-specific notification
- Ongoing contact with HOAs
- "Pardon Our Dust" meetings



Feedback/Ask Questions



In Writing:

- Comment sheets
- Email connectroute7@vdot.virginia.gov

In Person:

Court Reporter here tonight

By Phone:

• Hotline (24/7) 833-777-7411

Online:

Visit connectroute7.org





Question and Answer Session

connectroute7.org
ConnectRoute7@vdot.virginia.gov
Hotline (24/7) 833-777-7411

